BEFORE THE ILLINOIS POLLUTION CONTROL BOARD

MARTIN MAGGIO, Petitioner ٧. COUNTY OF WINNEBAGO, WINNEBAGO COUNTY BOARD and WINNEBAGO LANDFILL COMPANY.

LLC,

No. PCB 13-10

(Pollution Control Facility Siting Appeal)

Respondents

PETITIONER'S FIRST REQUEST FOR PRODUCTION OF DOCUMENTS

Now comes Petitioner, Martin Maggio ("Maggio"), by his attorneys, Jeep & Blazer, LLC, and pursuant to 35 IADC 101.616, hereby requests that Respondents produce the documents requested herein at the offices of Jeep & Blazer, L.L.C., 24 N. Hillside Avenue, Suite A, Hillside, Illinois 60162 on or before October 12, 2012.

DEFINITIONS AND INSTRUCTIONS

Α. "Winnebago County" shall refer to and include Winnebago County, Illinois, the Winnebago County Board, and their elected officials, agents, employees, instrumentalities and agencies.

B. "WLC" shall refer to and include Winnebago Landfill Company, LLC and its officers, members, managers, agents, employees and attorneys.

C. "Application" shall refer to Site Location Application filed on January 17, 2012 by WLC for the expansion of WLC's existing municipal solid waste landfill located North of Edson Road and West of U.S. Interstate 39 in Southern Winnebago County.

D. "Hearing" shall refer to the public hearing on the Application commenced on April 23, 2012 and closed on April 30, 2012.

E. Whenever reference is made to any person or entity by name, such reference shall be deemed to include all of the person's or entity's agents, employees or attorneys and the entity's subsidiaries, affiliates, merged, consolidated or acquired predecessors, divisions and holding or parent companies and includes present and former officers, directors, shareholders, agents, employees and attorneys.

F. "Documents" shall include all written material or other tangible medium of reproduction of every kind or description, however produced or reproduced, including, without limitation, correspondence, notes, memoranda, recordings, photographs, letters, financial statements, tax returns, bank account statements, specifications, inspection reports, blueprints, drawings, diagrams, charts, summaries, computer printouts, computer data, microfilm, microfiche, records of oral conversations, diaries, calendars, field reports, logs, job minutes, job meetings, analyses, projections, work papers, tape recordings, films, video tapes, models, statistical statements, graphs, laboratory and engineering reports and notebooks, plans, minutes or records of meetings, minutes or records of conferences, lists of persons attending meetings or conferences, reports and/or summaries of investigations, opinions, or reports of consultants, appraisals, evaluations, records, contracts, agreements, leases, invoices, receipts, preliminary drafts, however denominated, by whomever prepared, to whomever addressed, which are in possession of the respondent as defined herein. Further, "documents" includes any copies of documents which are not identical duplicates of originals, including, but not limited to, all drafts of whatever date and copies with typed or handwritten notations, and any other form of reporting, storing, maintaining or indexing such information,

including, without limitation, electronic storage, computer storage, shorthand notes, diagrams, magnetic cards and other forms of storage.

G. "Relating to or reflecting" shall refer to documents that contain or refer in any way, directly or indirectly, to or in any legal, logical or factual way connected with a paragraph of any document of this Request.

H. "Person" includes any individual, corporation, trust, and any other collective organization or entity unless the context clearly indicates reference to an individual person.

I. Wherever appropriate herein, the singular form of a word should be interpreted to include the plural, and vice versa.

J. As used herein, "and" as well as "or" should be considered either disjunctively or conjunctively as necessary to bring within the scope of this Request any documents which might otherwise be construed to be outside its scope.

K. In producing documents responsive to this Request, you are requested to indicate for which paragraph each document is responsive.

L. If any document requested by this Request has been destroyed, mutilated, altered, redacted, or discarded, that document must be identified by stating:

- (1) The name and address of the sender of the document;
- (2) The name and address of the author of the document;
- (3) The name and address of all entities to whom the document was addressed;
- (4) The name and address of all entities to whom a copy of the document was sent;

- (5) The name and address of all entities known to Defendants who had seen the document or participated in communications about the document;
- (6) The job title of each entity listed in (1) through (5) above;
- (7) The name and address of all entities known to Defendants who have received or currently possess a copy of the document;
- (8) The date of the document;
- (9) The date of destruction, alteration, mutilation, redaction, or discard of the document, manner of destruction, alteration, mutilation, redaction, or discard of the document, and reasons for destruction, alteration, mutilation, redaction, or discard of the document;
- (10) A brief description of the nature and subject of the document; and
- (11) The entity authorizing and performing the destruction, alteration, mutilation, redaction, or discard of the document.

M. If you object to any of the definitions or instructions herein, or to any of these specific requests herein, state in writing each objection and the grounds thereof.

N. You are requested to produce an affidavit stating whether the production is complete in accordance with this Request.

O. This Request shall be deemed continuing so as to require prompt, further and supplemental production if you obtain possession of documents responsive to any request herein.

P. If you assert that any document called for by this request is privileged, you shall provide the following information with respect to each document:

- (1) Its date;
- (2) Its author;

- (3) All addresses of recipients of the original or copies thereof;
- (4) A brief description of its subject matter and physical size; and
- (5) The nature of the privilege claimed.

DOCUMENTS REQUESTED

1. All documents relating to or reflecting the Application that are not included in the Record filed with the Pollution Control Board pursuant to 35 IADC 107.300.

2. All documents received or created by any member of the Winnebago County Board relating to or reflecting the Application that are not included in the Record filed with the Pollution Control Board pursuant to 35 IADC 107.300.

3. All documents relating to or reflecting WLC that are not included in the Record filed with the Pollution Control Board pursuant to 35 IADC 107.300.

4. All documents relating to or reflecting any participant in the Hearing that are not included in the Record filed with the Pollution Control Board pursuant to 35 IADC 107.300.

5. All documents relating to or reflecting WLC's existing municipal solid waste landfill located North of Edson Road and West of U.S. Interstate 39 in Southern Winnebago County that are not included in the Record filed with the Pollution Control Board pursuant to 35 IADC 107.300.

6. All documents relating to or reflecting the expansion of WLC's existing municipal solid waste landfill located North of Edson Road and West of U.S. Interstate 39 in Southern Winnebago County that are not included in the Record filed with the Pollution Control Board pursuant to 35 IADC 107.300.

7. All documents, not otherwise filed with the Pollution Control Board as part of the record herein, including, but not limited to, notes, drafts, memoranda,

correspondence and transcripts, considered by the Winnebago County Board regarding the Application.

8. All documents relating to or reflecting the AFFIDAVIT OF COMPLIANCE WITH 4151LCS 5/39.2(b) signed by George Mueller, a copy of which is attached hereto as Exhibit A, including, but not limited to, all documents relating to or reflecting the transmittal to and receipt of the NOTICE OF INTENT TO FILE A REQUEST FOR LOCAL SITING APPROVAL OF A NEW POLLUTION CONTROL FACILITY WITH THE COUNTY OF WINNEBAGO, attached as Exhibit A to said Affidavit, by all persons and entities to whom said Notice is alleged to have been sent.

9. A list identifying all persons or entities to whom the foregoing Notice is alleged to have been sent, as to whom no confirmation of receipt of said Notice was returned.

10. All documents relating to or reflecting the AFFIDAVIT OF COMPLIANCE WITH PRE-HEARING NOTICE REQUIREMENTS OF 415 ILCS 5/39.2(d) signed by George Mueller, a copy of which is attached hereto as Exhibit B, including, but not limited to, all documents relating to or reflecting the transmittal to and receipt of the NOTICE OF PUBLIC HEARING ON A REQUEST FOR LOCAL SITING APPROVAL OF A NEW POLLUTION CONTROL FACILITY WITH THE COUNTY OF WINNEBAGO, attached as Exhibit A to said Affidavit, by all persons and entities to whom said Notice is alleged to have been sent.

11. A list identifying all persons or entities to whom the foregoing Notice is alleged to have been sent, and as to whom no confirmation of receipt of said Notice was returned.

Respectfully Submitted, Martin Maggio

By: _____ One of his attorneys

Michael S. Blazer (ARDC No. 6183002) Thomas S. Yu (ARDC No. 6273289) Jeep & Blazer, LLC 24 N. Hillside Avenue, Suite A Hillside, IL 60162 (708) 236-0830 Fax: (708) 236-0828 mblazer@enviroatty.com tsyu@enviroatty.com

EXHIBIT A

STATE OF ILLINOIS COUNTY OF WINNEBAGO BEFORE THE WINNEBAGO COUNTY BOARD

In Re: THE APPLICATION OF WINNEBAGO LANDFILL COMPANY, LLC, FOR SITING APPROVAL OF A NEW POLLUTION CONTROL FACILITY

AFFIDAVIT OF COMPLIANCE WITH 415 ILCS 5/39.2(b)

GEORGE MUELLER, being first duly sworn on oath, deposes and states as follows:

1. I am an attorney licensed to practice in the State of Illinois with my principal office located at 609 E. Etna Road, Ottawa, Illinois, 61350.

2. I am one of the attorneys for Winnebago Landfill Company, LLC, and it was my responsibility to prepare, publish and serve pre-filing notices as required in 415 ILCS 5/39.2(b).

3. 415 ILCS 5/39.2(b) requires that no later than fourteen (14) days prior to a request for location approval of a pollution control facility, the applicant shall cause written notice of such request to be served either in person or by registered mail, return receipt requested, on the owners of all property within the subject area not wholly owned by the applicant and on the owners of all property within 250 feet in each direction of the lot line of the subject property, said owners being such persons or entities which appear from the authentic tax records of the county in which such facility is to be located, provided, that the number of all feet occupied by all public roads, streets, alleys and other public

1

ways shall be excluded in computing the 250 feet requirement, provided further that in no event shall this requirement exceed 400 feet, including public streets, alleys and other public ways. Section 39.2(b) further provides that such notice shall be served upon members of the general assembly from the legislative district in which the proposed facility is located and shall be published in a newspaper of general circulation published in the county in which the site is located. Section 39.2(b) further provides that such notice shall state the name and address of the applicant, the location of the proposed site, the nature and size of the development, the nature of the activity proposed, the probable life of the proposed activity, the date when the request for site approval will be submitted, and a description of the right of persons to comment on such request.

4. The Notice prepared and served in connection with the aforesaid requirement is attached hereto and made a part hereof as Exhibit A. Said Notice conforms to the requirements of Section 39.2(B).

5. I identified the names and address of all members of the General Assembly from the legislative district in which the proposed facility is located by using information publically maintained and available on the Illinois General Assembly internet website www.ilga.gov.

6. I caused a copy of the Notice to be published in the Rockford Registered Star, a newspaper of general circulation in the county in which the application is pending on December 28, 2011. A copy of the actual publication and proof of publication is attached hereto and made a part hereof as Exhibit B.

2

On December 13, 2011, I searched the authentic tax records in 7. Winnebago County and Ogle County to ascertain the names and addresses of all owners of the subject property and all other property within 400 feet of the subject property. In Winnebago County, I first visited the office of the Treasurer and was advised that the County Treasurer, the County Supervisor of Assessments, and the County Recorder jointly maintain a consolidated computer database of the authentic tax records of the County. I was told that this database is generally updated daily. I was also provided with plat books, section maps and line drawings which enabled me to accurately identify the parcel index numbers of properties in proximity to the subject property. I was provided access to a computer in the County Recorder's office to access the consolidated database of authentic records for the purpose of identifying owner names and addresses associated with the parcel identification numbers. The process in Ogle County was essentially the same, and County also has a consolidated computer database of official tax records maintained and updated on a daily basis. The only difference in the Ogle County process was that Ogle County also has a GIS department which maintains online maps from which the parcel identification numbers of adjoining properties could be identified without having to access hard copies of plat books or section maps.

8. Attached hereto and made a part hereof as Exhibit C is the full and complete list of all individuals and entities which were sent pre-filing Notice pursuant to 415 ILCS 5/39.2(b). This includes all owners of property and members of the General Assembly who were entitled to Notice.

3

9. On December 27. 2011, I caused the consolidated computer databases of official tax records in Winnebago County and Ogle County to be searched again to ascertain whether there had been any changes or additions since my previous search.

10. On December 26 and December 27, 2011, certified mail Notice was sent to all individuals and entities set forth on Exhibit C. Copies of the certified mail receipts for all of these Notices are attached hereto and made a part hereof as Exhibit D.

11. The siting application herein was filed on January 17, 2012.

12. All of the foregoing complies fully and completely with the pre-filing notice requirements of 415 ILCS 5/39.2(b).

FURTHER AFFIANT SAYETH NOT.

GEORGE MUELLER

Sworn to and subscribed before me this _____ day of April, 2012.

Notary Public

George Mueller ARDC No. 1980947 MUELLER ANDERSON & ASSOCIATES 609 East Elna Road Ottawa, IL 61350 Telephone (815) 431-1500 Facsimile (815) 431-1501

NOTICE OF INTENT TO FILE A REQUEST FOR LOCAL SITING APPROVAL OF A NEW POLLUTION CONTROL FACILITY WITH THE COUNTY OF WINNEBAGO

YOU ARE HEREBY NOTIFIED, pursuant to Section 39.2(b) of the Illinois Environmental Protection Act ("the Act"), 415 ILCS 5/39.2(b), that the Applicant, Winnebago Landfill Company, LLC ("WLC"), whose address is 5450 Wansford Way, Suite 201, Rockford, IL., 61109, will file its request for siting approval for a new pollution control facility with the County of Winnebago, 404 Elm Street, Rockford, Illinois 61101, on January 17, 2012. In its request the Applicant will seek approval to site, construct, expand and operate the Winnebago Landfill located generally across from WLC's landfill office at 8403 Lindenwood Road, Rockford, Illinois 61109, east of Ill. Rte. 251, west of US Interstate 39 and north of Edson Rd. The Applicant will seek approval to laterally expand the existing sanitary landfill facility to the east.

The proposed expansion would increase the permitted disposal area (i.e., the waste footprint) from 196.81 acres to 419.19 acres on a total site of 797.387 acres (the present site being 433.47 acres). The proposed expansion would have a maximum height of 1002 feet msl.

The proposed facility would be a non-hazardous solid waste landfill. The Applicant will develop and operate a modern, secure sanitary landfill for the disposal of municipal solid waste and non-hazardous special waste, only as approved by the Illinois Environmental Protection Agency and other regulatory



agencies or as authorized by statute. The waste accepted for disposal will be general municipal waste generated by residential, commercial and industrial sources and construction and demolition debris. The proposed facility has a projected life of approximately 25 years after start-up, which is projected to occur

in 2020.

The legal description of the property on which the expanded Winnebago

Landfill will be located is:

Part of Section 36 and part of the Southeast Quarter of Section 35, all in Township 43 North, Range 1 East of the Third Principal Meridian and part of the of Sections 31 and 32, Township 43 North, Range 2 East of the Third Principal Meridian, bounded and described as follows, to-wit: Beginning at the Southwest corner of the Southeast Quarter of said Section 36; thence South 88 degrees 40 minutes 57 seconds West. along the south line of the Southwest Quarter of said Section 36, a distance of 2,638.46 feet to the southwest corner of the Southwest Quarter of said Section 36; thence South 88 degrees 42 minutes 25 seconds West, along the south line of the Southeast Quarter of said Section 35, a distance of 53.27 feet to the easterly right-of-way line for Illinois Route 251, as now laid out and used; thence North 01 degrees 59 minutes 02 seconds West, a distance of 311.06 feet; thence northeasterly along a circular curve to the right having a radius of 17,205.63 feet and whose center lies to the east an arc distance of 914.91 feet (the chord across the last described circular curve course bears North 02 degrees 02 minutes 10 seconds East, 914.80 feet); thence South 54 degrees 54 minutes 45 seconds East, a distance of 260.77 feet; thence South 73 degrees 22 minutes 24 seconds East, a distance of 219.36 feet; thence South 89 degrees 38 minutes 12 seconds East, a distance of 214.09 feet; thence North 77 degrees 23 minutes 58 seconds East, a distance of 139.25 feet; thence North 50 degrees 40 minutes 55 seconds East, a distance of 1,082.30 feet; thence North 70 degrees 40 minutes 03 seconds East, a distance of 378.89 feet; thence North 89 degrees 50 minutes 58 seconds East, a distance of 669.29 feet to the North-South half section line of said Section 36: thence North 01 degrees 00 minutes 37 seconds West, along the North-South half section line of said section 36, a distance of 2,442.82 feet; thence North 44 degrees, 57 minutes, 33 seconds East, a distance of 1,526.72 feet to the North line of the Northeast Quarter of said Section 36; thence North 88 degrees 42 minutes 22 seconds East, along the north line of the Northeast Quarter of said Section 36, a distance of 1,548.56 feet to the northeast corner of the Northeast Quarter of said Section 36; thence South 00 degrees 56 minutes 21 seconds East, along the east line of the Northeast Quarter of said Section 36, a distance of 1,801.38 feet to the southwesterly right-of-way line for County Highway 11A (commonly known as Lindenwood Road); thence South 49 degrees 03 minutes 37 seconds East, along said right-of-way line, 356.72 feet; thence South 52 degrees 18 minutes 16 seconds East, along said right-of-way line, 23.01 feet; thence North 00 degrees 31 minutes 44 seconds East, 62.94 feet to the centerline of County Highway 11A (Lindenwood Road); thence Southeasterly along a circular curve to the left, having a center which lies 716.14 feet to

the Northeast, an arc distance of 15.02 feet (the chord across the previously described circular curve course bears South 51 degrees 42 minutes 16 seconds East, 15.02 feet); thence South 52 degrees 18 minutes 16 seconds East, along said centerline, 259.97 feet; thence South 37 degrees 41 minutes 44 seconds West, 50.00 feet to the Southwesterly right-of-way line for County Highway 11A (Lindenwood Road); thence South 52 degrees 18 minutes 16 seconds East, along said right-of-way line ,123.30 feet; thence South 38 degrees 05 minutes 50 seconds East, along said right-of-way line. 444.23 feet to the South line of the Northwest Quarter of Section 31, Township 43 North. Range 2 East of the Third Principal Meridian; thence North 88 degrees 21 minutes 11 seconds East, along said line, 53.79 feet to the centerline of County Highway 11A (Lindenwood Road); thence southeasterly along a circular curve to the right having a center which lies 955.00 feet to the Southwest, an arc distance of 362.48 feet (the chord across the previously described circular curve course bears South 11 degrees 47 rninutes 41 seconds East, 360.31 feet); thence South 00 degrees 55 minutes 16 seconds East, along said centerline, a distance of 1,472.95; thence South 00 degrees 06 minutes 55 seconds East, a distance of 185.21 feet; thence North 64 degrees 32 minutes 03 seconds East, a distance of 2316.15 feet; thence North 63 degrees 33 minutes 38 seconds East, a distance of 424.48 feet; thence North 86 degrees 51 minutes 49 seconds East, a distance of 592.03 feet; thence North 63 degrees 47 minutes 55 seconds East, a distance of 837.88 feet; thence North 26 degrees 12 minutes 05 seconds West, a distance of 182.72 feet; thence North 64 degrees 02 minutes 29 seconds East, a distance of 2070.98 feet; thence South 01 degrees 30 minutes 18 seconds East, a distance of 855.19 feet; thence North 87 degrees 29 minutes 14 seconds East, a distance of 2283.20 feet; thence South 89 degrees 14 minutes 17 seconds East, a distance of 69.11 feet to the West Right of Way line for Interstate Route 39; thence South 00 degrees 37 minutes 00 seconds East, a distance of 1590.78 feet; thence South 88 degrees 20 minutes 46 seconds West, a distance of 67.93 feet; thence South 01 degrees 16 minutes 43 seconds East, a distance of 591.98 feet; thence South 88 degrees 24 minutes 38 seconds West, a distance of 18.03 feet; thence South 40 degrees 51 minutes 08 seconds West, a distance of 124,16 feet; thence South 88 degrees 20 minutes 46 seconds West, a distance of 3278.10 feet; thence South 88 degrees 20 minutes 46 seconds West, a distance of 4506.14 feet; thence North 90 degrees 00 minutes 00 seconds West, a distance of 635.67 feet; thence North 00 degrees 00 minutes 00 seconds West, a distance of 499.01 feet; thence South 88 degrees 21 minutes 59 seconds West, 364.83 feet to the East line of Section 36. Township 43 North, Range 1 East of the Third Principal Meridian; thence South 88 degrees 21 minutes 59 seconds West, 341.76 feet; thence South 00 degrees 56 minutes 21 seconds East, 155.11 feet to the centerline of the Kilbuck Creek; thence northwesterly, along the centerline of said creek, 301.00 feet more or less (the chord across the previously described irregular creek course bears North 68 degrees 40 minutes 19 seconds West, 278.12 feet); thence South 68 degrees 39 minutes 36 seconds West, 363.84 feet to the centerline of the Kilbuck Creek; thence northwesterly, along the centerline of said creek. 530.00 feet, more or less, to the West line of the Southeast Quarter of the Southeast Quarter of said Section 36, (the chord across the previously described irregular creek course bears North 49 degrees 15 minutes 28 seconds West, 508.97 feet); thence South 00 degrees 58 minutes 29 seconds East, along said line, 716.05 feet to the South line of said Section 36; thence South 88 degrees 43 minutes 13 seconds West, along said line, 1,319.84 feet to the point of beginning. Situated in the County of Winnebago and the State of Illinois; containing 797.387 acres, more or less.

YOUR RIGHT TO COMMENT ON THE REQUEST

On January 17, 2012, the Applicant will file with the County of Winnebago, Illinois, its Request for Siting Approval, in both electronic and paper format. The request will include the substance of the Applicant's proposal and supporting documents.

The request filed by the Applicant with the Winnebago County Clerk will be available for your inspection in the Winnebago County Clerk's office located at 404 Elm Street, Rockford, Illinois 61101, during normal business hours daily, not including weekends or holidays. Copies of the request or any part thereof will be available from the Winnebago County Clerk upon payment of the actual cost of reproduction, as outlined in the Illinois Freedom of Information Act (5 ILCS 140/1 *et seq.*)

The County of Winnebago must hold at least one public hearing no sooner than 90 days but no later than 120 days from its receipt of the Request for Siting Approval. Notice by publication of such hearing will be provided. You may appear at the hearing and may participate in the proceedings provided you register with the Winnebago County Clerk as a party to the proceeding prior to the commencement of the hearing. Any person may also file written comments with the Winnebago County Clerk or make oral public comment at the public hearing concerning the appropriateness of the proposed site for its intended purpose. The Winnebago County Board shall consider any comment received or postmarked from the date of acceptance of the application through and until thirty (30) days after the date of the last public hearing. Said written comments shall

be mailed or delivered to the Winnebago County Clerk, 404 Elm Street, Rockford, Illinois 61101. For further information concerning the hearing procedures and your right to participate and comment, please consult the Act (415 ILCS 5/39.2) and Article II of the Chapter 42 of the Winnebago County Code, as amended, as well as the rules and procedures for the conduct of such public hearings established by the County Board.

Respectfully submitted,

Winnebago Landfill Company, LLC

By:_____

George Mueller, Attorney Mueller Anderson, P.C. 609 E. Etna Rd. Ottawa, Illinois 61350 815-431-1500

PROOF OF PUBLICATION

STATE OF ILLINOIS County of Winnebago City of Rockford: ss.

GateHouse Media Illinois Holdings, Inc., a corporation organized and existing under and pursuant to the laws at the state of Delaware with its principle office in the City of Fairport, Monroe County, New York certifies that it is the publisher of

}

The Rockford Register Star

that such paper is secular newspaper of general circulation in Winnebago County, Illinois, that it is printed and published in the city of Rockford, Winnebago County, Illinois aforesaid, it hereby further certifies that a notice of which the annexed notice is a true copy, has been legally published in said newspaper.

time for one successive That the first publication was on the 28th day of 20_1/ the last publication was on the 28th day of 20 11 her

it further certifies that said newspaper has been regularly published for one year prior to the first publication of said notice.

In WITNESS WHEREOF the said GateHouse Media Illinois Holdings, Inc, published aforesaid, has hereunto caused its corporate name to be hereunto signed on this <u>2014</u> day of <u>COMPU</u> A.D. 20<u>11</u> by its duly authorized agent pursuant to a resolution adopted by the Board of Directors of GateHouse Media Illinois Holdings, Inc.

RESOLVED, that a certificate of publication of legal notices may be signed on behalf of this corporation and its corporate name with or without its corporate seal by any or either of the following officers or agents:

President, Secretary, Asst. Secretary. Comptroller, or Cashier or designees of any of them. GATEHOUSE MEDIA ILLINOIS HOLDINGS, INC

By Its 900.00 Paid Printers Fee \$ 20

	EXHIBIT	
tabbies	B	



Justiant to Section 32.(b) of the Illinois Environmental Protection Act "the Act", 415 tection Act "the Act", 415 cant. Winnebago Landfill Company. LLC ("WIC"), whose address is 54.50 Wansford Way, suite 201, Rockford, IL, 61109, will file its request for siting approval for a new pollution control facility with the Country of Winnebago, 404 Elm Street, Rockford, Illinois seek approval to Site, construct, expand, and operate the Winnebago Landfill to the Winnebago Landfill to the Winnebago Rod, Rockford, Underwood Rod, Rockford, Illinois G109, east of III. Ret 21, west of US intersitate 39 and north of Edson Rd, The Applicant will seek approval to laterally expand the existng santar landfill facility to the east.

The proposed expansion would increase the permitted disposal area (i.e., the waste tootprint) from 196.81 acress to 419.13 acres on a total site of 797.387 acres (the present site being 433.47 acres). The proposed expansion, would have a maximum height of 1002 feet msl. The proposed facility would be a non-hazardous solid waste landhill. The Applicant will develop and aperate a

The proposed facility would be a non-fazardous solid waste landfill. The Applicant will develop and operate a moderil sedute sanitary landfill for the disposal of municipal solid waste and nonhazardous special waste only as approved by the filinois Environmental Protection Agency and other regulatory agencies or as authorized by statute. The waste accepted for disposal will be general agencies or as authorized by statute. The waste accepted for disposal will be general aminicipal waste generated by residential, commercial and con-

struction and demolition debris. The proposed facility has a projected life of approximately 25 years after start-up, which is projected to occur in 2020.

The legal description of the property on which the expanded winnebago Landfill

art of Section 36 and part of the Southeast Quarter of Sec-ion 35, all in Township 43 USE

way line for County Highwa 11A (commonly known as Li denwood Road); thence Sout onds East, along said ri way line, 356.72 feet; South 52 degrees 18 m 16 seconds East, along right-of-way line, 23.01 thence North 00 degre minutes 44 seconds 62.94 feet to the centerli County Highway 11A denwood Road); th Southeasterly along a cir curve to the left, havi, center which lies 716.14 to the Northeast, an arc tance of 15.02 feet (the c across the previously scribed circular curve co bears South 51 degrees minutes 16 seconds E 15.02 feet; thence South degrees 18 minutes 36.5 onds East, along said cem line, 259.97 feet; thence South degrees 18 minutes 44.5 onds West, 50.00 feet to 1 Southwesterly ...ight-of-w line for Connty Highway 11 (Lindenwood Road); then South 52 degrees 18 minute 16 seconds East, along said right-of-way line ;123.30 feet thence South 39 degrees 1 uong said right-of-way. line 14.22 feet to the South 16 seconds East, along said center to 1.50.7 feet; thence south 52 degrees 18 minute 16 seconds Cast; along said right-of-way line ;123.30 feet thence South 39 degrees 1 minutes, 50 seconds East uong said right-of-way. line 14.23 feet to the South line of the Northwest Quarter of Sec on 31, Township 43 North ange 2 East, along said re, 53.79 feet, to the center-e of County Highway 11 inderwood Road); thence orth 88 degrees 21 minutes South 24 degrees 21 minutes South 25 degrees 31 minute subord Said and and school school oss, the previously, de-bed circular curve course is South 11 degrees 47 utes 41 seconds East 31 feet; thence South and res 53.50 met ŏ sec-of 87

283.20 feet; thence South 89 legrees 14 minutes 17 UR RIGHT TO COMMENT I THE REQUEST

The request filed by the Applicant with the Winnebago County Clerk will be available for Your inspection in the Winnebago County Clerk's office locared al-404 Linn Street, Nocktore, dimois selido, durng, normal business, hours addy not individe services of the method the county of the method and the services of the method method the services of the services of the services of the request for Services of the serv

cant's proposa 19 documents. the

nd sup-

and may participate in the proceedings provided you register with the Winnebago County Clerk as a party to the proceeding prior to the commencement of the hearing. Any person may also file wiftten comments with the Winnebago County Clerk or make oral public comment at the public hearing concerning the appropriateness of the proposed site for its intended purpose. The Winnebago County Board shall consider any constrained from the date of acceptance of the application through and until thirty (30) days after the date of face acceptance of the application through and until thirty (30) days after the date of face acceptance of the application through and until thirty (30) days after the date of face acceptance of the application through and until thirty (30) days after the date of face acceptance of the application through and until thirty (30) days after the date of face acceptance of the application the winnebago County Clerk, 404 Elm Street, Rockford, sillinois follol: for further information concerning the hearing procedures and your right to participate and comment please consult the Act (415 ILCS 5/39.2) and Article It of the Chatter 42 of the Winnebago County Code, as amended, as well as the conduct of such public hearings estabished by the County Board. Respectfully submitted, Winnebago Langffill Company, LLC by: Mueller Anderson, P.C. 695 E. Ema Rd.

28, .:-

Hildebrand Trust 4994 Edson Rd. Route 1 Rockford, IL 61109

TLC Properties, Inc. 5101 Hwy. 51 South Janesville, IL 53546

Debra Barness 8676 Harrisville Rd. Rockford, IL 61109

Winnebago Landfill Co., LLC 1401 N. Second Street Attn: Chris Pemberton Rockford, IL 61107


Ruth M. Ekberg 8065 Harrisville Rd. Rockford, IL 61109

Winnebago Landfill Co., LLC P.O. Box 5523 Rockford, IL 61125

Sindy Goodman 3306 Edson Rd. Rockford, IL 61109

Anthony Senatre, Trustee 2955 Lapey St. Rockford, IL 61109

B. Jean Winquist, Trustee 8102 Lindenwood Rd. Rockford, IL 61109



Ekberg Materials, Inc. 4332 O'Connell Street Rockford, IL 61109

Roger Allen, Trustee 3915 Rockview Rd. Rockford, IL 61109

Winnebago Reclamation Services, Inc. 1401 N. Second St. Rockford, IL 61107

Helen Beaman, Trustee Beaman TR 2011 2833 4th St. Rockford, IL 61109

Gary B. Thompson 6474 N. Kilbuck Rd. Monroe Center, IL 61052

Torri D. Troutman 16619 E. Edson Rd. Rockford, IL 61109

Elizabeth R. Brown 3430 S. Kent Rd. Pearl City, IL 61062

Dorothy E. Stanbery, Trustee DES Revocable Trust 1705 Electric Park Dr. Sycamore, IL 60178

Jose Bolanos 16483 E. Edson Rd. Rockford, IL 61109 The National Bank & Trust Co. Lowe Trust 100 1350 W. Prairie Dr. Sycamore, IL 60178

The National Bank & Trust Co. c/o Richard Katz 1350 W. Prairie Dr. Sycamore, IL 60178

Skipton T. Mckenzie 8770 N. Kilbuck Rd. Monroe Center, IL 61052

Republic Services Property Tax Property Tax Dept. P.O. Box 29246 Phoenix, AZ 85038

David G. Mears 208 N. West St. Wheaton, IL 60187

Raymond R. Ravagnie 8974 N. Limestone Road Rockford, IL 61109

Alpine Bank & Trust Company (2011 – 1039908) Attn: James Barker 1700 N. Alpine Road Rockford, IL 61107

Rockford Township Hwy Dept. 404 N Springfield Avenue Rockford, IL 61101

JMD Real Estate Holdings LLC 4752 Baxter Road Rockford, IL 61109

Senator Dave Syverson 34th District M103D Capitol Building Springfield, IL 62706

Representative Joe Sosnowski 69th District 998 Belvidere Rd. Suite 3 Belvidere, IL 61008

Senator J. Bradley Burzynski 1101 DeKalb Ave. Sycamore, IL 60178

David Arthur Barsness 8676 Harrisville Rd. Rockford, IL 61109

Illinois Department of Transportation District 2 819 Depot Avenue Dixon, IL 61021

Barton Anderson 33 Briar Lane Rockford, IL 61103

Helen Beaman, Trustee Beaman TR 2011 2833 S. 4th St. Rockford, IL 61109

Douglas Hildebrand c/o Hildebrand Trust 4994 Edson Rd. Route 1 Rockford, IL 61109

Robert J. Goerlitz 325 Mitchell Dr. Wilmington, DE 19808 Barry Erwin 8631 Harrisville Rd. Rockford, IL 61109

Chicago Title Land Trust Co. TR 2803115 171 N. Clark St. LL Chicago, IL 60601

Glen Ekberg 8065 Harrisville Rd. Rockford, IL 61109

ACME Solvent Reclaiming 1915 20th Ave. Rockford, IL 61104

Sam R. Vincent 8812 Lindenwood Rd. Monroe Center, IL 61052

Commonwealth Edison Attn: Tax Dept. P.O. Box 767 Chicago, IL 60690

Jean Winquist 8102 Lindenwood Rd. Rockford, IL 61109

Scott Taylor 3161 Baxter Rd. Rockford, IL 61109

Robert Allen, Trustee 3915 Rockview Rd. Rockford, IL 61109

Winnebago Landfill Co., LLC P.O. Box 5523 Rockford, IL 61125

Gensler Gardens, Inc. 8631 11th St. Davis Junction, IL 61020

Deborah K. Thompson 6474 N. Kilbuck Rd. Monroe Center, IL 61052

David J. Brown 3430 S. Kent Rd. Pearl City, IL 61062

Elizabeth Brown P.O. Box 723597 Atlanta, GA 31139

Curtis D. Ruthe 16515 E. Edson Rd. Rockford, IL 61109

Maribel Ayala 16483 E. Edson Rd. Rockford, IL 61109

National Bank & Trust Co. 1350 W. Prairie Dr. Sycamore, IL 60178

First National Bank & Trust, Trustee Trust #B86006981 401 E. State St. Rockford, IL 61104 Kenneth C. Pearson 8962 N. Kilbuck Rd. Monroe Center, IL 61052

Ronald A. Darosa and David G. Mears, Trustees 208 N. West St. Wheaton, IL 60187

Gensler Gardens, Inc. 13280 Edson Rd. Davis Junction, IL 61020

John F. Polecastro Jr., Trustee 2385 Baxter Road Rockford, IL 61109

Porter Brothers, Inc. 1401 N. Second Street Rockford, IL 61107

Larry K. Seagren 8282 Harrisville Road Rockford, IL 61109

Senator Christine J. Johnson 35th District 303 I Stratton Office Building Springfield, IL 62706

Senator Dave Syverson 34th District 200 South Wyman Street Suite 302 Rockford, IL 61101 Representative Charles E. Jefferson 67th District 109 Capitol Building Springfield, IL 62706 Senator J. Bradley Burzynski 200 S. Wyman Suite 301 Rockford, IL 61101

Debra Barsness 8676 Harrisville Rd. Rockford, IL 61109

National Bank & Trust Co. Trust/Katz & Grabbe 2855 N. 1st St. Dekalb, IL 60115

Fifth Third Bank As Trustee P.O. Box 16017 Loves Park, IL 61111

John Beaman, Trustee Beaman TR 2011 2833 S. 4th St. Rockford, IL 61109

Gladys Hildebrand c/o Hildebrand Trust 4994 Edson Rd. Route 1 Rockford, IL 61109

David Arthur Barness 8676 Harrisville Rd. Rockford, IL 61109

Winnebago Landfill Co., LLC P.O. Box 5523 Rockford, IL 61125

Maggio Truck Center, Inc. 4752 Baxter Rd. Rockford, IL 61109 ACME Site Remediation Co. 1401 N. Second St. Rockford, IL 61107

James Goodman 3306 Edson Rd. Rockford, IL 61109

Frances L. Vincent 8812 Lindenwood Rd. Monroe Center, IL 61052

Rockford S&T Land Corp. c/o Joe Stachnik, Treasurer 1422 Pier Dr. Davis, IL 61019-9656

Ekberg Material 1615 E. Lake of the Woods Ct. Mahomet, IL 61853

Linda Taylor 3161 Baxter Rd. Rockford, IL 61109

Geraldine M. Allen 3299 Rotary Rd. Rockford, IL 61109

John Beaman, Trustee Beaman TR 2011 2833 4th St. Rockford, IL 61109

Nordic Investment Corp. 6901 Kishwaukee Rd. Rockford, IL 61109 Joe L. Troutman 16619 E. Edson Rd. Rockford, IL 61109

David Brown P.O. Box 723597 Atlanta, GA 31139

Robert D. Stanbery, Trustee RDS Revocable Trust 1705 Electric Park Dr. Sycamore, IL 60178

Jean P. Ruthe 16515 E. Edson Rd. Rockford, IL 61109

Warren O. Lowe, Trustee Lowe Trust 100 513 S. Locust Sycamore, IL 60178

Richard Katz 2855 N. 1st St. DeKalb, IL 60115

Chicago Title Land Trust Co. Trust #B86006981 171 N. Clark St. LL Chicago, IL 60601

BFI Waste Systems Attn: Drew Bergenthal Mallard Lake Landfill 26 W. 580 Schick Rd. Hanover Park, IL 60103

Ronald A. Darosa 208 N. West St. Wheaton, IL 60187 Gensler Gardens 8631 11th St. Davis Junction, IL 61020

Evelyn B. Polecastro, Trustee 2385 Baxter Road Rockford, IL 61109

Rockford Township Hwy Comm 404 N Springfield Avenue Rockford, IL 61101

Cynthia Seagren 8282 Harrisville Road Rockford, IL 61109

Senator Christine J. Johnson 35th District 1711 DeKalb Avenue Suite 2 Sycamore, IL 60178

Representative Joe Sosnowski 69th District 228-N Stratton Office Building Springfield, IL 62706

Representative Charles E. Jefferson 67th District 200 S. Wyman Suite 304


Senator J. Bradley Burzynski M103D State Capitol Springfield, IL 62706

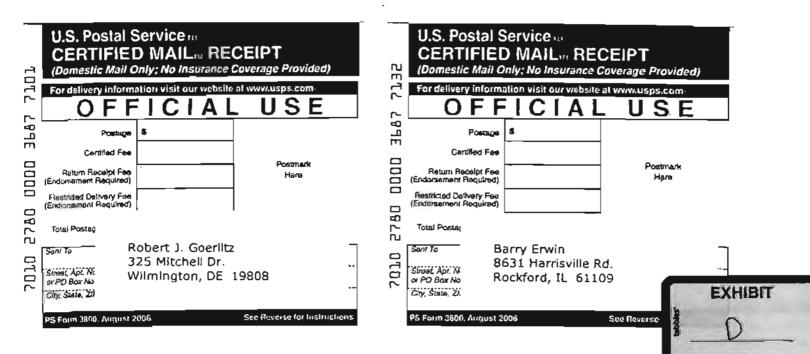
Winnegbago Reclamation Service, Inc. 5450 Wansford Way Suite 201 Rockford, IL 61109 Karen Anderson 33 Briar Lane Rockford, IL 61103


ACME Solvent Reclaiming c/o Illinois Secretary of State 213 State Capital Springfiled, IL 62756

Gensler Gardens, Inc. 13280 E. Edson Rd. Davis Junction, IL 61020





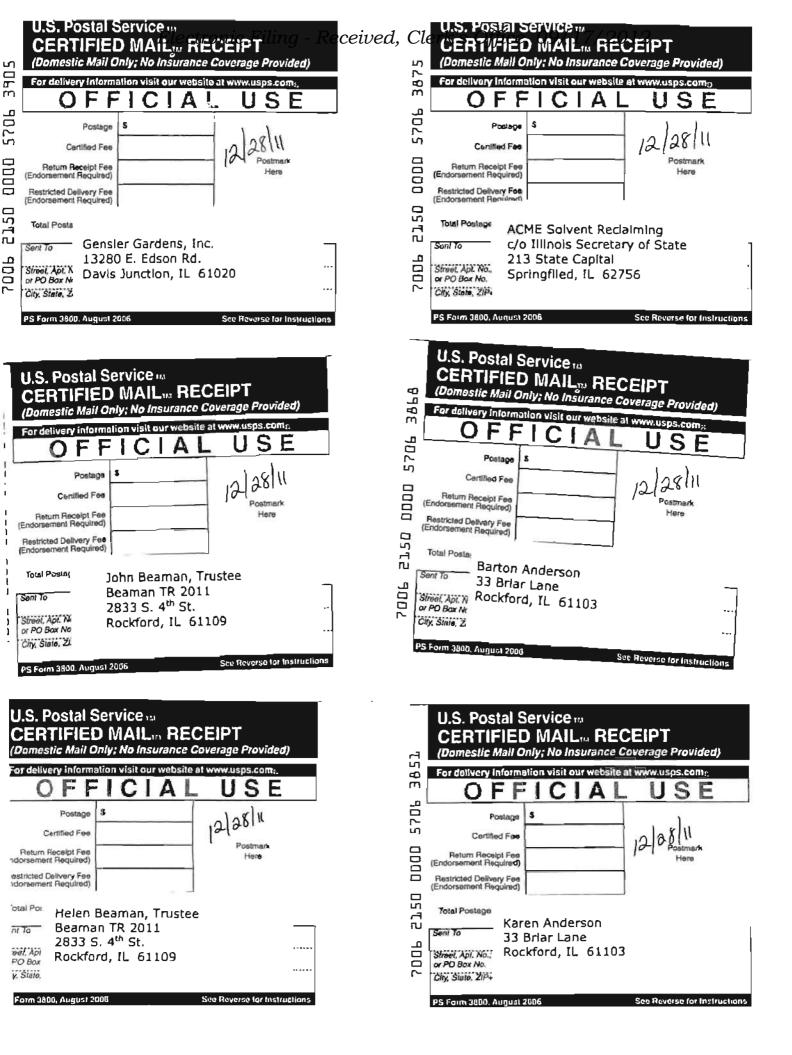





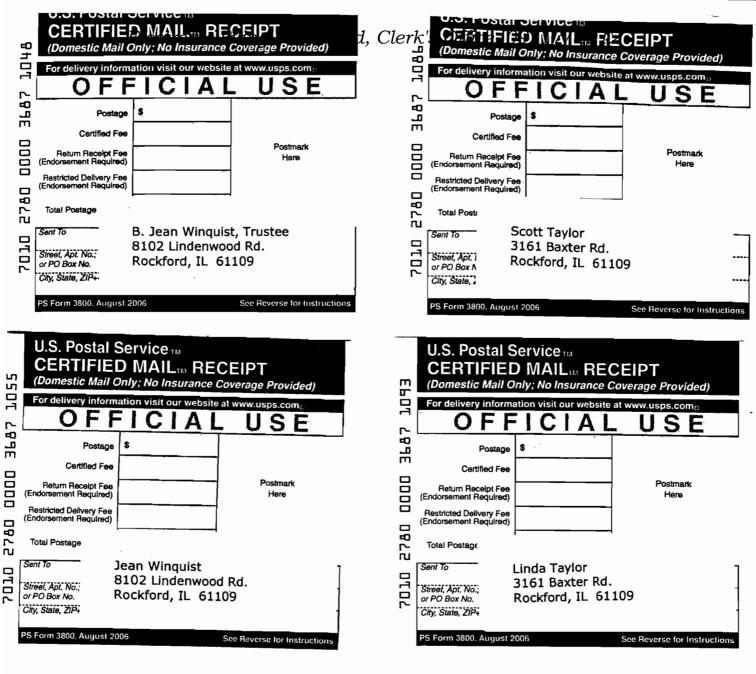






17 7194	U.S. Postal Service Ma CERTIFIED MAIL (A) RECEIPT (Domestic Mail Only; No Insurance Coverage Provided)				
	For delivery inform	ation vísit our wøbsite at v			
		ICIAL	USE		
368	Postage	\$			
	Certified Fee				
0000	Rotum Rocalpi Fee (Endorsement Required)		Postnark Here		
	Restricted Delivery Fea (Endorsement Required)				
2780	jateo9 laloT				
	Sent To	Slen Ekberg	٦		
D10	Company Acre No.	8065 Harrisville Rd.			
2	or PO Box No. h City, State, 21	Rockford, IL 61109			
	OF France SRAD Annual	1007 6	na Davasaa kas kusta siis		
	P5 Form 3800. August 3	2006 S	ee Reverse for histructions		
90	U.S. Postal S CERTIFIED		IPT		
ססבי	U.S. Postal S CERTIFIED (Domestic Mail O	Service III MAIL III RECE	IPT erage Provided)		
7 7200	U.S. Postal S CERTIFIED (Domestic Mail O	Service 114 MAIL 114 RECE Inly; No Insurance Cov	IPT erage Provided)		
B 7	U.S. Postal S CERTIFIED (Domestic Mail O	Service 114 MAIL 114 RECE Inly; No Insurance Cov	IPT erage Provided)		
3687	U.S. Postal S CERTIFIED (Domestic Mail O For delivery informs OFF	OMAIL TAL RECE MAIL TAL RECE Inly: No Insurance Cove ation visit our vietsite at v ICIAL	IPT erage Provided) www.usps.comp USE		
3687	U.S. Postal S CERTIFIED (Domestic Mail O For delivery information OFF Postage Contribut Fee Basum Becelot Fee	OMAIL TAL RECE MAIL TAL RECE Inly: No Insurance Cove ation visit our vietsite at v ICIAL	IPT erage Provided)		
0000 3687	U.S. Postal S CERTIFIED (Domestic Mail O For delivery information OFF Postage Carulted Fee	OMAIL TAL RECE MAIL TAL RECE Inly: No Insurance Cove ation visit our vietsite at v ICIAL	Postmark		
0000 3687	U.S. Postal S CERTIFIED (Domestic Mail O For delivery information OFF Postage Caruthed Fee (Endorsoment Regulard) Restricted Delivery Fee	OMAIL TAL RECE MAIL TAL RECE Inly: No Insurance Cove ation visit our vietsite at v ICIAL	Postmark		
2780 0000 3687	U.S. Postal S CERTIFIED (Domestic Mail O For delivery information OFF Postage Contified Fee Return Receipt Fee (Endorsement Required) Restricted Delivery Fee (Endorsement Required) Restricted Delivery Fee (Endorsement Required) Total Posts	CME Site Remedia	LIPT erage Provided) www.usps.comp USE		
2780 0000 3687	U.S. Postal S CERTIFIED (Domestic Mail O For delivery information O For delivery information Postage Contified Fee Return Receipt Fee (Endorsement Required) Restricted Delivery Feo (Endorsement Required) Total Posta	MAIL TAL RECE MAIL TAL RECE Inly; No Insurance Cove ation visit our vrebsite at v ICLAL	LIPT erage Provided) www.usps.comp USE VOStmark Hore		
0000 3687	U.S. Postal S CERTIFIED (Domestic Mail O For delivery information O For delivery information Postage Contified Fee Return Receipt Fee (Endorsement Required) Restricted Delivery Feo (Endorsement Required) Total Posta	CME Site Remedia	LIPT erage Provided) www.usps.comp USE VOStmark Hore		

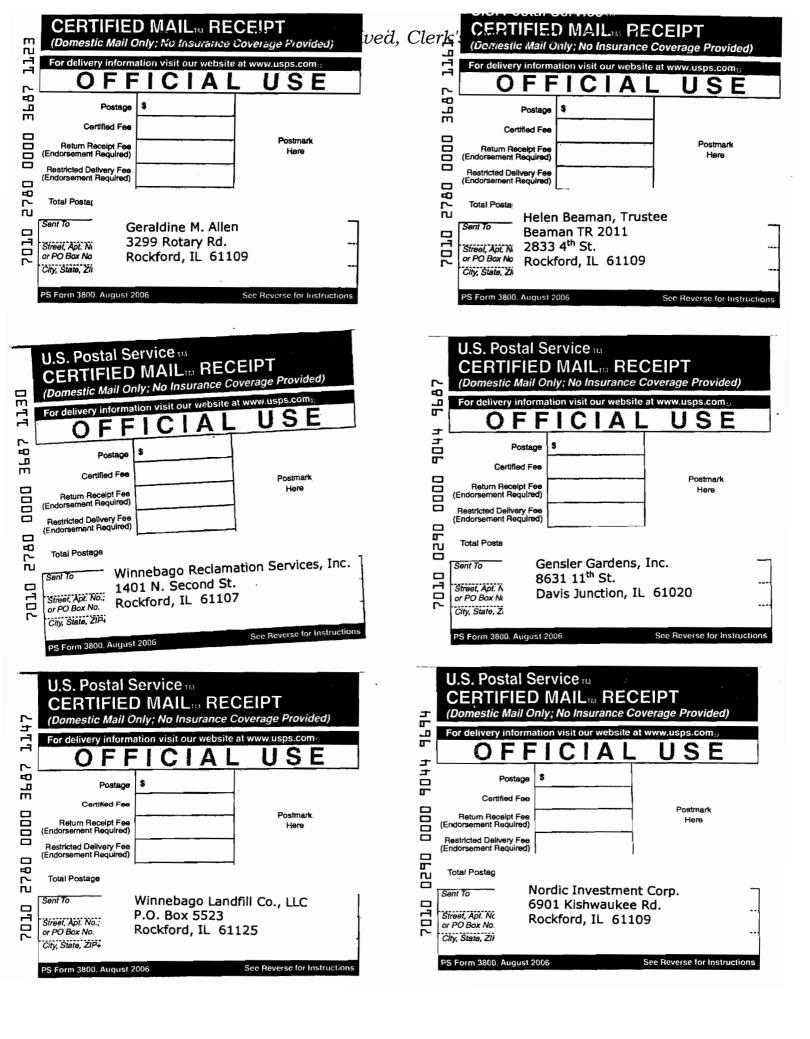


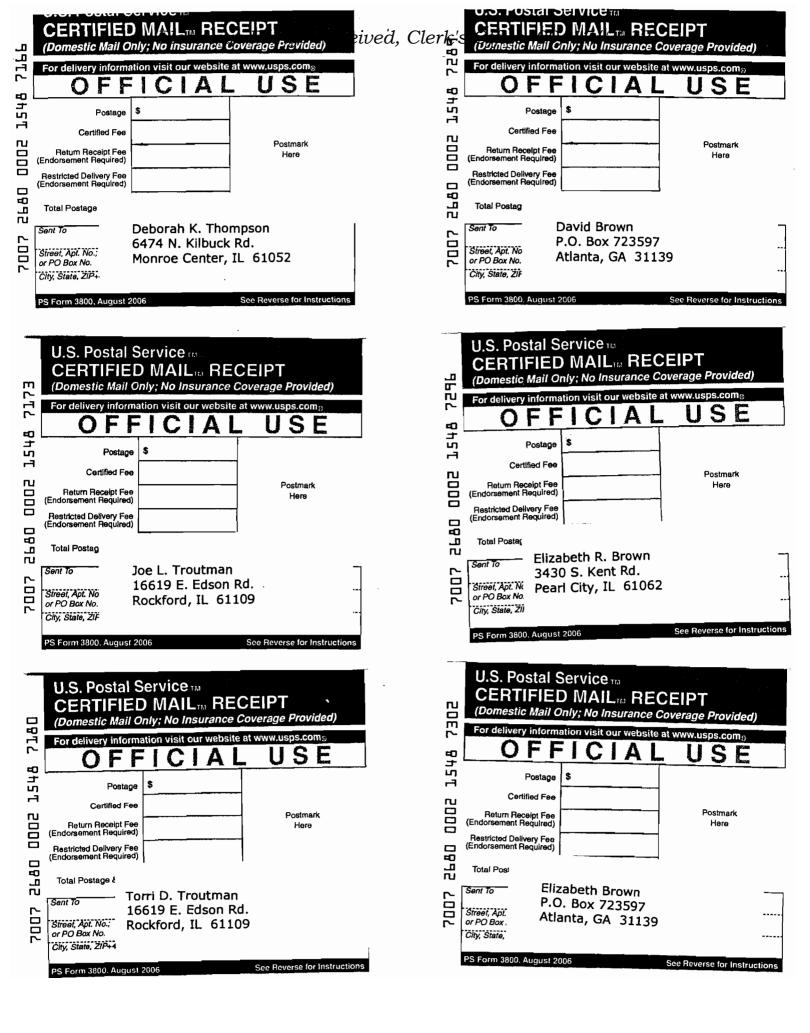


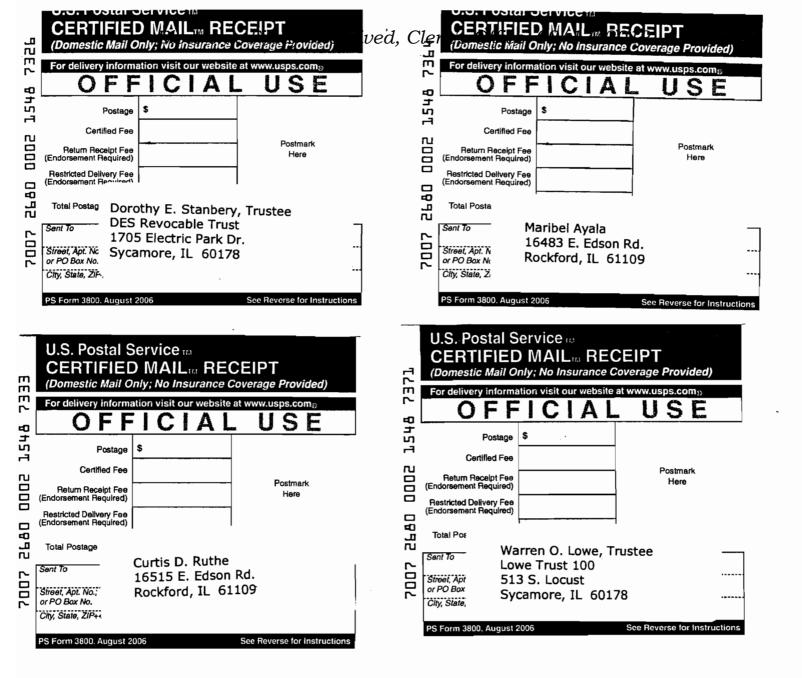






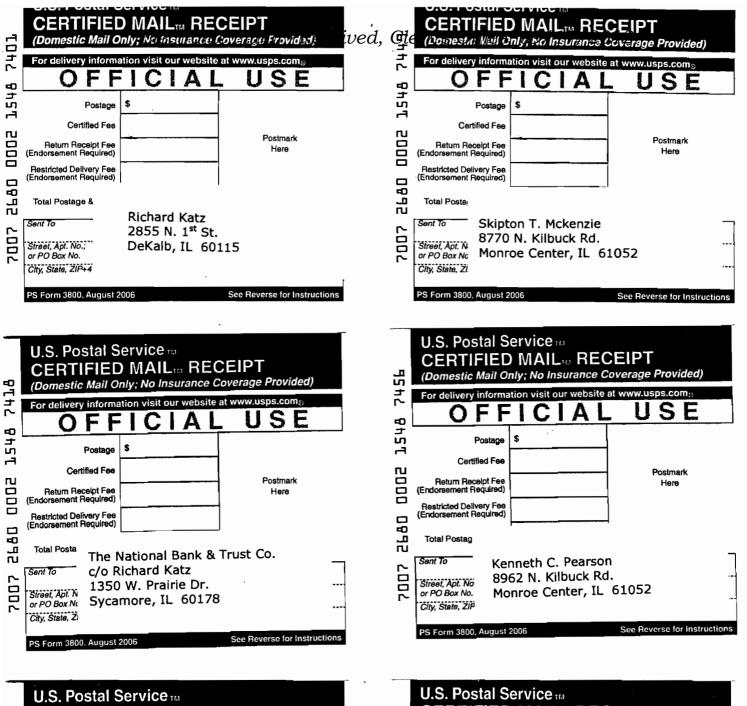






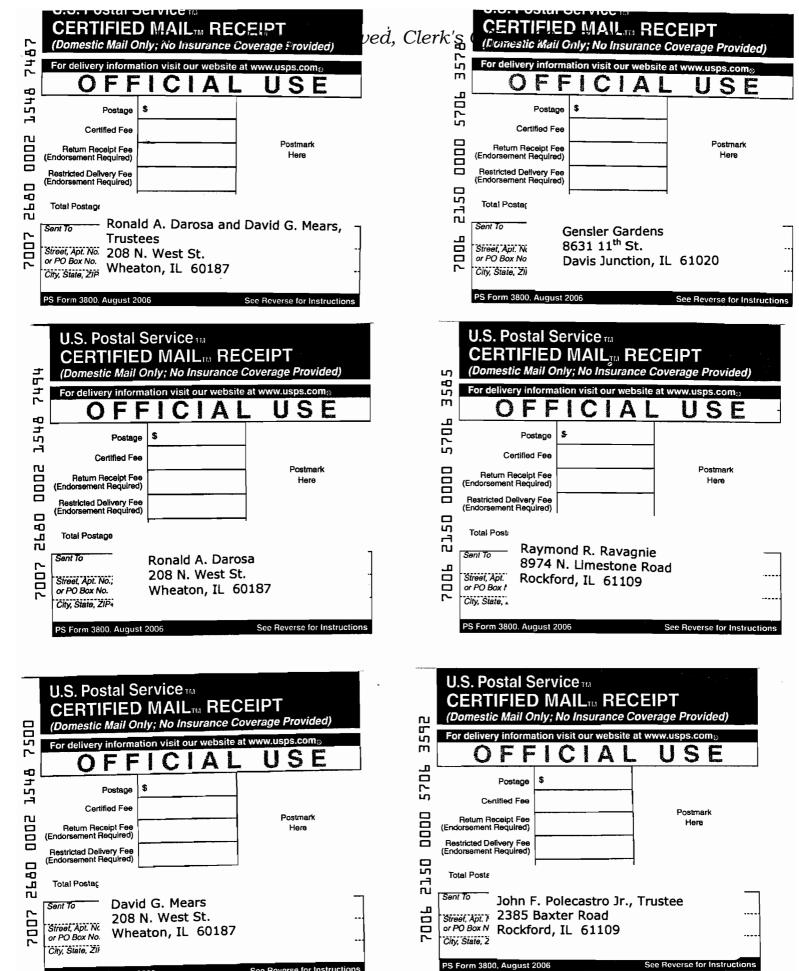







5 C	U.S. Postal Service TA CERTIFIED MAIL TA RECEIPT (Domestic Mail Only; No Insurance Coverage Provided)				
7		ation visit our website			
-0	OFF	FICIAL	. USE		
5	Postage	\$			
гл ил	Certifled Fee				
000	Return Receipt Fee (Endorsement Required)		Postmark Here		
	Restricted Delivery Fee (Endorsement Required)				
2680		& Trust, Trustee			
2	40	st #B86006981 1 E. State St.			
7002	Street, Apt. No	ckford, IL 61104	1		
	PS Form 3800. August 2	2006	See Reverse for Instructions		


2463		Gervice TM DMAIL TM REC Only; No Insurance C	
7	For delivery inform	ation visit our website	at www.usps.com
	OFF	ICIAL	. USE
1548	Postage	\$	
п.	Certified Fee		
000	Return Receipt Fee (Endorsement Required)		Postmark Here
	Restricted Delivery Fee (Endorsement Required)		
9 9 1		FI Waste System	
r~	Sent To A	ttn: Drew Berge	nthal
7007		allard Lake Land 6 W. 580 Schick	
		anover Park, IL	
	PS Form 3800. August 2	2006	See Reverse for Instructions

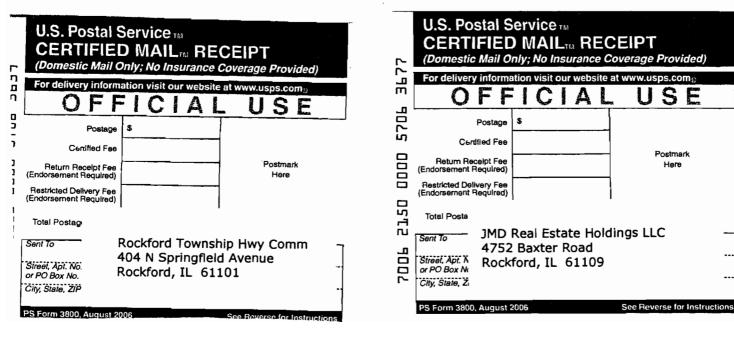


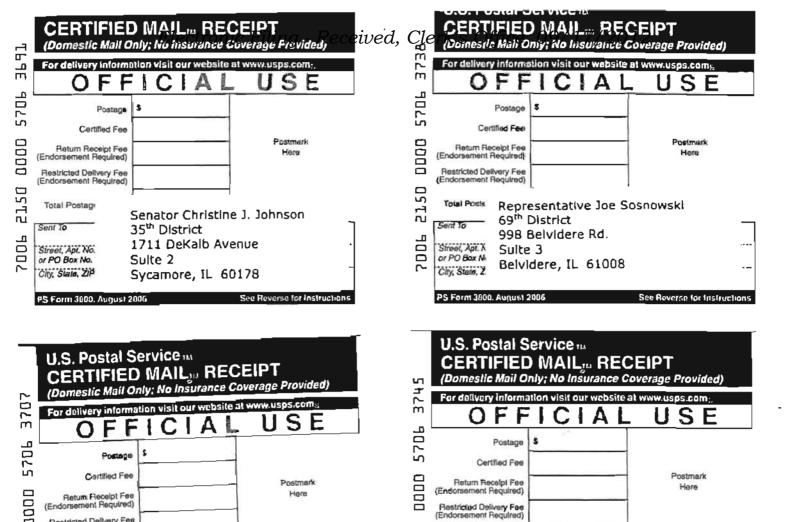
PS Form 3800. August 2006

See Reverse for Instructions









50

5

90

See Reverse for Instructions

Total Posta

City, State, 2

PS Form 3800, August 2000

67th District

or PO Box Nc Springfield, IL 62706

Street, Apt. N. 109 Capitol Building

Sent To



Senator Dave Syverson

M103D Capitol Building

Springfield, IL 62706

34th District



Representative Charles E. Jefferson

...

See Reverse for Instructions

50

5

هـ

Restricted Delivery Fee (Endorsement Required)

PS Form 3800, August 2006

Total Posta

Street, Apt. N

or PO Box N City, State, Z.

Sent lio




P-

or PO Box No.

City, State, ZIP+

PS Form 3800, August 2006



M103D State Capitol

Springfield, IL 62706

٩

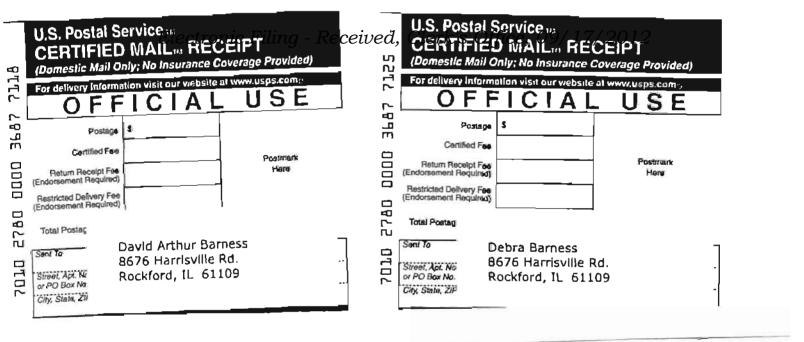
Street, Apt. No.


or PO Box No.


Street, Apt. No.; 819 Depot Avenue

Dixon, IL 61021

See Reverse for Instructions








1 7990 71	(Domestic Mail	Service of rom DMAIL 113 RE Only: No Insurance of nation visit our website FICIAL	CEIPT Coverage Provided)		For delivery info	ED MAIL RE	Coverage Provided)
2780 0000 368	Postage Centified Fee Return Receipt Fee (Endorsement Required) Restricted Delivery Fee (Endorsement Required) Total Postage		Postmark Hare	2780 0000 3h	Certified Fe Return Receipt Fe (Endorsament Required Restricted Delivery Fe (Endorsement Required Tota) Postag	e	Posimerk Høre
10102	Sent To Street, Apt. No.; or PO Box Mo. City, State, ZiP+ PS Form 3800, Atlgust	Sam R. Vincent 8812 Underwood Monroe Center, 2005		0102	Street, Apt. No.	c/o Joe Stachnik, 1422 Pler Dr. Davis, IL 61019-	Treasurer









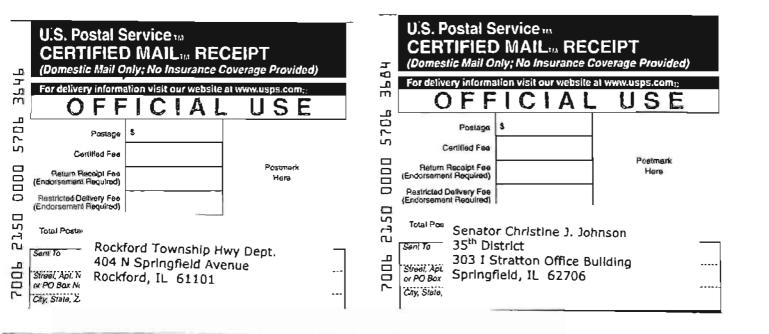
 _	U.S. Postal Service TM CERTIFIED MAIL MRECEIPT (Domestic Mail Only; No Insurance Coverage Provided)			
		ation visit our website a		
	Postage Cardlied Fee	s ICIAL		
0000	Rotum Receipt Fee (Endorsament Required) Restricted Onlivery Fee (Endorsement Required)		Histo	
0690	Total Postal	B. Thompson	-	
7010	647	4 N. Kilbuck Rd. roe Center, IL 61	 1052	

וב יכ	Domestic Mail O	ervice Tal MAIL IN REC Inly: No Insurance Ca Mon visit our website a ICIAL	EIP I overage Provided)	ived, Cle	(Domestic Mail C	D MAIL RE	Coverage Provided)
שאכע 2000 (Postage Certified Fee Return Receipt Fee (Endorsement Regulred) Restricted Dalivary Fee (Endorsement Regulred)	1	Postniark Kore	80 0005 7 81	Postage Certified Fee Rotum Receipt Fee (Endorsement Required) Restricted Delivery Fee (Endorsement Required)		Postmark Horo
7007 2680	Total Postas	Davld J. Brown 3430 S. Kent Rd. Pearl City, IŁ 610)62 See Reverse for Instructions	, . 2007 26	Sent To	Robert D. Stanbe RDS Revocable T 1705 Electric Par Sycamore, IL 60	rust 'k Dr. –






U.S. Postal Service on to Film CERTIFIED MAIL TA RECE (Domestic Mail Only: No Insurance Cover For delivery information visit our website at we	rage Provided)	<i>Clerk</i> פטקב	(Domestic Mail O	Service 14 MAIL 15 REC Inly: No Insurance C ation visit our website ICIAL	overage Provided)	
Centilea Foo Return Receipt Foe (Endorsement Required) Resultcied Delivery Fee	Poelmurk Hore	0 0000 5706	Postage Certilled Fee Asturn Roceipt Fee (Endorsemont Roguired) Restricted Delivery Fee (Endorsement Reguired)	\$	Postmark Here	
(Endorsement Required) Total Po Sent To Sent To S		7006 ZJ51	Total Postagi Seni To Sireel, Api, No., or PO Bax No. City, State, Zik PS Form 3809, August	Evelyn B. Poleca 2385 Baxter Roz Rockford, IL 61	ad	lions







U.S. Postal Service na **CERTIFIED MAIL** RECEIPT (Domestic Mail Only; No Insurance Coverage Provided) 3006 For delivery information visit our website at www.usps.com FFICIAL USE 0 5706 \$ Postage Certified Fee 0000 Postmark Return Receipt Fee (Endorsement Required) Here Restricted Delivery Fee (Endorsement Required) 2150 Total Posta **Debra Barsness** Sent To 7006 8676 Harrisville Rd. Street, Apt. N or PO Box Nc City, State, Zl Rockford, IL 61109 See Reverse for Instructions

Clerk's Office, 09/17/2012

EXHIBIT B

STATE OF ILLINOIS COUNTY OF WINNEBAGO BEFORE THE WINNEBAGO COUNTY BOARD

In Re: THE APPLICATION OF WINNEBAGO LANDFILL COMPANY, LLC, FOR SITING APPROVAL OF A NEW POLLUTION CONTROL FACILITY

AFFIDAVIT OF COMPLIANCE WITH PRE-HEARING NOTICE REQUIREMENTS OF 415 ILCS 5/39.2(d)

GEORGE MUELLER, being first duly sworn on oath, deposes and states as follows:

1. I am an attorney licensed to practice in the State of Illinois with my principal office located at 609 E. Etna Road, Ottawa, Illinois, 61350.

2. I am one of the attorneys for Winnebago Landfill Company, LLC, and it was my responsibility to prepare, publish and serve pre-hearing notice as required in 415 ILCS 5/39.2(d).

3. Attached hereto and made a part hereof as Exhibit A is the Notice of Public Hearing on a Request for Local Siting Approval of a New Pollution Control Facility with the County of Winnebago, which Notice I prepared and which is the Notice that was served and published in this matter. This Notice complies with the requirements of 415 ILCS 5/39.2(d).

4. On April 3, 2012, I caused a copy of the aforesaid Notice to be published in the Rockford Register Star, a newspaper of general circulation in Winnebago County. Attached hereto and made a part hereof as Exhibit B is a copy of said publication.

1

5. Attached hereto and made a part hereof as Exhibit C is the list of all public officials and entities which were entitled to notice of the siting hearing herein, said list including all members of the General Assembly from the district in which the proposed site is located, the governing authority of every municipality contiguous to the proposed site, the governing body of the county adjacent to the proposed site and the Environmental Protection Agency.

6. On March 30, 2012, certified mail notice was sent to all of the individuals and entities identified on Exhibit C. Attached hereto and made a part hereof as Exhibit D is proof of said certified mail notices in the form of the certified mail receipts issues by the U.S. Postal Service.

7. The foregoing constitutes complete and full compliance with the requirements of 415 ILCS 5/39.2(d).

FURTHER AFFIANT SAYETH NOT.

GEORGE MUELLER

Sworn to and subscribed before me this _____ day of April, 2012.

Notary Public


George Mueller ARDC No. 1980947 MUELLER ANDERSON & ASSOCIATES 609 East Etna Road Ottawa, IL 61350 Telephone (815) 431-1500 Facsimile (815) 431-1501

NOTICE OF PUBLIC HEARING ON A REQUEST FOR LOCAL SITING APPROVAL OF A NEW POLLUTION CONTROL FACILITY WITH THE COUNTY OF WINNEBAGO

YOU ARE HEREBY NOTIFIED, pursuant to Section 39.2(d) of the Illinois Environmental Protection Act ("the Act"), 415 ILCS 5/39.2(d), that a public hearing has been scheduled to commence on Monday, April 23, 2012, at 9:00 a.m. at the Winnebago County Board Room located on the 8th floor, Winnebago County Courthouse, 400 W. State St., Rockford, Illinois 61101, on the application of Winnebago Landfill Company, LLC ("WLC"), whose address is 5450 Wansford Way, Suite 201, Rockford, IL, 61109, for siting approval for a new pollution control facility filed with the County of Winnebago on January 17, 2012. In its request the Applicant seeks approval to site, construct, expand and operate the Winnebago Landfill located generally across from WLC's landfill office at 8403 Lindenwood Road, Rockford, Illinois 61109, east of Ill. Rte. 251, west of US Interstate 39 and north of Edson Rd. The Applicant seeks approval to laterally expand the existing sanitary landfill facility to the east.

The proposed facility would be a non-hazardous solid waste landfill. The Applicant will develop and operate a modern, secure sanitary landfill for the disposal of municipal solid waste and non-hazardous special waste, only as approved by the Illinois Environmental Protection Agency and other regulatory agencies or as authorized by statute.

The legal description of the property on which the expanded Winnebago Landfill will be located is:



Part of Section 36 and part of the Southeast Quarter of Section 35, all in Township 43 North, Range 1 East of the Third Principal Meridian and part of the of Sections 31 and 32, Township 43 North, Range 2 East of the Third Principal Meridian, bounded and described as follows, to-wit: Beginning at the Southwest corner of the Southeast Quarter of said Section 36; thence South 88 degrees 40 minutes 57 seconds West, along the south line of the Southwest Quarter of said Section 36, a distance of 2.638.46 feet to the southwest corner of the Southwest Quarter of said Section 36; thence South 88 degrees 42 minutes 25 seconds West, along the south line of the Southeast Quarter of said Section 35, a distance of 53.27 feet to the easterly right-of-way line for Illinois Route 251, as now laid out and used; thence North 01 degrees 59 minutes 02 seconds West, a distance of 311.06 feet; thence northeasterly along a circular curve to the right having a radius of 17,205.63 feet and whose center lies to the east an arc distance of 914.91 feet (the chord across the last described circular curve course bears North 02 degrees 02 minutes 10 seconds East, 914.80 feet; thence South 54 degrees 54 minutes 45 seconds East, a distance of 260.77 feet; thence South 73 degrees 22 minutes 24 seconds East, a distance of 219.36 feet; thence South 89 degrees 38 minutes 12 seconds East, a distance of 214.09 feet; thence North 77 degrees 23 minutes 58 seconds East, a distance of 139.25 feet; thence North 50 degrees 40 minutes 55 seconds East, a distance of 1,082.30 feet; thence North 70 degrees 40 minutes 03 seconds East, a distance of 378.89 feet; thence North 89 degrees 50 minutes 58 seconds East, a distance of 669.29 feet to the North-South half section line of said Section 36; thence North 01 degrees 00 minutes 37 seconds West, along the North-South half section line of said section 36, a distance of 2.442.82 feet; thence North 44 degrees, 57 minutes, 33 seconds East. a distance of 1,526.72 feet to the North line of the Northeast Quarter of said Section 36: thence North 88 degrees 42 minutes 22 seconds East, along the north line of the Northeast Quarter of said Section 36, a distance of 1,548.56 feet to the northeast corner of the Northeast Quarter of said Section 36; thence South 00 degrees 56 minutes 21 seconds East, along the east line of the Northeast Quarter of said Section 36, a distance of 1,801.38 feet to the southwesterly right-of-way line for County Highway 11A (commonly known as Lindenwood Road); thence South 49 degrees 03 minutes 37 seconds East, along said right-of-way line, 356.72 feet: thence South 52 degrees 18 minutes 16 seconds East, along said right-of-way line, 23.01 feet; thence North 00 degrees 31 minutes 44 seconds East, 62.94 feet to the centerline of County Highway 11A (Lindenwood Road); thence Southeasterly along a circular curve to the left, having a center which lies 716.14 feet to the Northeast, an arc distance of 15.02 feet (the chord across the previously described circular curve course bears South 51 degrees 42 minutes 16 seconds East, 15.02 feet); thence South 52 degrees 18 minutes 16 seconds East, along said centerline, 259.97 feet; thence South 37 degrees 41 minutes 44 seconds West, 50.00 feet to the Southwesterly right-of-way line for County Highway 11A (Lindenwood Road); thence South 52 degrees 18 minutes 16 seconds East, along said right-of-way line ,123.30 feet; thence South 38 degrees 05 minutes 50 seconds East, along said right-of-way line, 444.23 feet to the South line of the Northwest Quarter of Section 31, Township 43 North, Range 2 East of

the Third Principal Meridian; thence North 88 degrees 21 minutes 11 seconds East, along said line, 53.79 feet to the centerline of County Highway 11A (Lindenwood Road); thence southeasterly along a circular curve to the right having a center which lies 955.00 feet to the Southwest, an arc distance of 362.48 feet (the chord across the previously described circular curve course bears South 11 degrees 47 minutes 41 seconds East, 360.31 feet); thence South 00 degrees 55 minutes 16 seconds East, along said centerline, a distance of 1,472,95; thence South 00 degrees 06 minutes 55 seconds East, a distance of 185.21 feet; thence North 64 degrees 32 minutes 03 seconds East, a distance of 2316.15 feet; thence North 63 degrees 33 minutes 38 seconds East, a distance of 424.48 feet: thence North 86 degrees 51 minutes 49 seconds East, a distance of 592.03 feet: thence North 63 degrees 47 minutes 55 seconds East, a distance of 837.88 feet: thence North 26 degrees 12 minutes 05 seconds West, a distance of 182.72 feet: thence North 64 degrees 02 minutes 29 seconds East, a distance of 2070.98 feet; thence South 01 degrees 30 minutes 18 seconds East, a distance of 855,19 feet: thence North 87 degrees 29 minutes 14 seconds East, a distance of 2283.20 feet: thence South 89 degrees 14 minutes 17 seconds East, a distance of 69.11 feet to the West Right of Way line for Interstate Route 39; thence South 00 degrees 37 minutes 00 seconds East, a distance of 1590.78 feet; thence South 88 degrees 20 minutes 46 seconds West, a distance of 67.93 feet; thence South 01 degrees 16 minutes 43 seconds East, a distance of 591.98 feet; thence South 88 degrees 24 minutes 38 seconds West, a distance of 18.03 feet; thence South 40 degrees 51 minutes 08 seconds West, a distance of 124.16 feet; thence South 88 degrees 20 minutes 46 seconds West, a distance of 3278.10 feet; thence South 88 degrees 20 minutes 46 seconds West, a distance of 4506.14 feet; thence North 90 degrees 00 minutes 00 seconds West, a distance of 635.67 feet; thence North 00 degrees 00 minutes 00 seconds West, a distance of 499.01 feet: thence South 88 degrees 21 minutes 59 seconds West, 364.83 feet to the East line of Section 36, Township 43 North, Range 1 East of the Third Principal Meridian; thence South 88 degrees 21 minutes 59 seconds West, 341.76 feet; thence South 00 degrees 56 minutes 21 seconds East, 155.11 feet to the centerline of the Kilbuck Creek; thence northwesterly, along the centerline of said creek, 301.00 feet more or less (the chord across the previously described irregular creek course bears North 68 degrees 40 minutes 19 seconds West, 278.12 feet); thence South 68 degrees 39 minutes 36 seconds West, 363.84 feet to the centerline of the Kilbuck Creek; thence northwesterly, along the centerline of said creek. 530.00 feet, more or less, to the West line of the Southeast Quarter of the Southeast Quarter of said Section 36, (the chord across the previously described irregular creek course bears North 49 degrees 15 minutes 28 seconds West, 508.97 feet); thence South 00 degrees 58 minutes 29 seconds East, along said line, 716.05 feet to the South line of said Section 36; thence South 88 degrees 43 minutes 13 seconds West, along said line, 1,319.84 feet to the point of beginning. Situated in the County of Winnebago and the State of Illinois; containing 797.387 acres, more or less.

YOUR RIGHT TO COMMENT ON THE REQUEST

The request filed by the Applicant with the Winnebago County Clerk is available for your inspection in the Winnebago County Clerk's office located at 404 Elm Street, Rockford, Illinois 61101, during normal business hours daily, not including weekends or holidays. Copies of the request or any part thereof are available from the Winnebago County Clerk upon payment of the actual cost of reproduction, as outlined in the Illinois Freedom of Information Act (5 ILCS 140/1 *et seq.*)

You may appear at the public hearing and may participate in the proceedings provided you register with the Winnebago County Clerk as a party to the proceeding prior to the commencement of the hearing. Any person may file written comments with the Winnebago County Clerk or make oral public comment at the public hearing concerning the appropriateness of the proposed site for its intended purpose. The Winnebago County Board shall consider any comment received or postmarked from the date of acceptance of the application through and until thirty (30) days after the date of the last public hearing. Said written comments shall be mailed or delivered to the Winnebago County Clerk, 404 Elm Street, Rockford, Illinois 61101. For further information concerning the hearing procedures and your right to comment, please consult the Act (415 ILCS 5/39.2) and Article II of Chapter 42 of the Winnebago County Code, as amended, as well as the rules and procedures for the conduct of such public hearings established by the County The public hearing may be continued from time to time after board. commencement as time requires and at the sound discretion of the hearing officer.

Respectfully submitted,

Winnebago Landfill Company, LLC

By:_

George Myeller, Attorney Mueller Anderson & Associates 609 E. Etna Road Ottawa, Illinois 61350 (815) 431-1500 12B ROCKFORD REGISTER STAR | TUESDAY, APRIL 03, 2012

NOTICE OF PUBLIC HEARING ON A REQUEST FOR LOCAL SITING APPROVAL OF A NEW POLLUTION CONTROL FACIL-ITY WITH THE COUNTY OF WINNEBAGO

I'V WITH THE COUNTY OF WINNEBAGO YOU ARE HEREBY NOTIFIED, pursuant to Section 39.2(d) of the Illinois Environmental Pro-tection Act ("the Act"), 415 ILCS 5/39.2(d), that a public hearing has been scheduled to commence on Monday, April 23, 2012, at 920 a.m. at the Winnebago County Board Room located on the 8th floor, Winnebago County Court-house, 400 W. State St, Rock-ford, Illinois 61101, on the ap-plication of Winnebago Land-fill Company, LLC ("WLC"), whose address is 5450 Wans-ford Way, Suite 201, Rockford IL, 61109, for sting approval for a new pollution control fa-cility filed with the County of Winnebago on January 17, 2012. In Its request the Appli-cant seeks approval to site, construct, expand and oper-ate the Winnebago Landfill of-cated generally across from WLC's Iandfill office at 8403 Lindenwood Road, Rockford, Illinois 61109, east of III. Rte. 251, west of US Interstate 39 and north of Edson Rd. The Applicant seeks approval to laterally expand the existing sanitary landfill facility to the east.

saintary tarumi torney to the east. The proposed facility would be a non-hazardous solid waste landfill. The Applicant will develop and operate a modern, secure sanitary land-fill for the disposat for munici-pal solid "waste and non-hazardous special waste only as approved by the illinois Environmental Protection Agency and other regulatory agencies or as authorized by statute. The legal description of the property on which the ex-panded Winnebago Landfill will be located is: Part of Section 36 and part of the Southeast Quarter of Sec-tion 35, all in Township 43 North, Range 1 East of the Third Principal Meridian and part of the for Sections 31 and 32, Township 43 North, Range 2 East of the Third Principal Meridian, bounded and de-scribed as follows, to-wit: Beginning at the Southwest Comer of the Southwest Quar-ter of said Section 36, thence South 88 degrees 40 minutes 57 seconds West, along the south line of the Southwest Quarter for said Section 36, thence South west courter of said Section 35, thence South 88 degrees 42 minutes 25 sec-onds West, along the south line of the Southwest Quarter of said Section 36, distance of s3.27 feet to the easterly right-of-way line for Illinois Route 251, as now laid out and used; thence North 01 de-grees 59 minutes 02 seconds West, a distance of 311.06 feet; thence northeasterly along a circular curve to the right having a radius of 11.205.61 feet and Whose cen-ter lies to the east an arc dis-

iance of 914.91 feet (the chord across the last described cir-cular curve course bears North 02 degrees 02 minutes 10 seconds East, 91.480 feet: thence South 54 degrees 54 minutes 45 seconds East, a distance of 210.36 feet; thence South 80 degrees 38 minutes 12 seconds East, a distance of 219.36 feet; thence North 77 degrees 21 minutes 25 seconds East, a distance of 1.082.30 feet; thence North 70 degrees 40 minutes 55 seconds East, a distance of 1.082.30 feet; thence North 50 degrees 40 minutes 58 seconds East, a distance of 378.89 feet; thence North 50 degrees 40 minutes 58 seconds East, a distance of 378.89 feet; thence North 80 degrees 50 minutes 58 seconds East, a distance of 68.29 feet to the North-South half section line of said Section 36; thence North 01 degrees 00 minutes 37 seconds West, along the North-South half section line of said section 36; a distance of 2.442.82 feet; thence North 88 degrees 57 minutes, 33 seconds East, a distance of 1.567.75 eet to the North Bis describer 36; a distance of the Northeast Quarter of said Section 36; a distance of 1.568.55 feet to the north 88 degrees 57 minutes, 33 seconds East, a distance of 1.568.55 feet to the north 9 degrees 03 minutes 37 seconds East, a distance of said Section 36; distance of 1.548.56 feet to the north 81 degrees 10 minutes 37 seconds East, a distance of said Section 36; thence South 00 degrees 56 minutes 31 seconds East, along the east line of the Northeast Quarter of said Section 36; thence South 00 degrees 18 minutes 31 seconds East, along said right-of-way line 56.72 feet; thence south 49 degrees 03 minutes 37 sec-onds East, along said right-of-way line 56.72 feet; thence South 52 degrees 18 minutes 31 seconds East, along Said county Highway 111A (Lin-denwood Road); thence South 52 degrees 18 minutes 31 seconds East, along Said county wither 12.30 feet; thence South 51 degrees 31 minutes 44 seconds East, 31 seconds East, along Said county wither 12.30 feet; thence South 52 degrees 31 minutes 44 seconds East, 31 seconds East, along

Prinčipal Meridian; thence North 88 degrees 21 minutes 11 seconds East, alogian and the second weight and the second second center which weight having a center which weight havi

341.76 feet; thence South 00 degrees 56 minutes 21 seco onds East, 155.11 feet to the centerline of the Kilbuck Creek; thence northwesterly, along the centerline of said creek, 301.00 feet more or less (the chord across the previ-ously described irregular creek course bears North 68 degrees 40 minutes 19 sec-onds West 278.12 feet); thence South 68 degrees 33 minutes 36 seconds West, the Kilbuck Creek; thence northwesterly, along the cen-terline of said creek, 530.00 feet, more or less, to the West line of the Southeast Quarter of the Southeast Source bears North 49 degrees 15 minutes 28 seconds West; 508.97 feet); thence South 00 degrees 58 minutes 29 sec-onds Kast, along said line, 716.05 feet to the South line of said Section 36; thence South 88 degrees 43 minutes 13 sec-onds West, along said line, 1,319.84 feet to the point of beginning. Situated in the County of Winnebago and the State of Illinois; containing 797.387 acres, more or less.

Winnebago Landfill Company,

LLC By: George Mueller, Attorney Mueller Anderson & Associates 609 E. Etna Road Ottawa, Illinois 61350 (815) 431-1500 RRS April 3, 2012

EXHIBIT

Senator J. Bradley Burzynski M103D State Capitol Springfield, IL 62706

Senator Christine J. Johnson 35th District 303 I Stratton Office Building Springfield, IL 62706

Representative Joe Sosnowski 69th District 998 Belvidere Rd. Suite 3 Belvidere, IL 61008


Village of New Milford Village Board of Trustees c/o Village Clerk 6771 South 11th Street Rockford, IL 61109

Ogle County Board 105 S. 5th Street, Suite 104 Oregon, IL 61061

Senator J. Bradley Burzynski 1101 DeKalb Ave. Sycamore, IL 60178

Senator Christine J. Johnson 35th District 1711 DeKalb Avenue Suite 2 Sycamore, IL 60178

Mr. John L. Kim Director of Illinois Environmental Protection Agency P.O. Box 19276 Springfield, IL 62794-9276



Village of Cherry Valley Village Board of Trustees c/o Village Clerk 806 E. State Street Cherry Valley, IL 61016

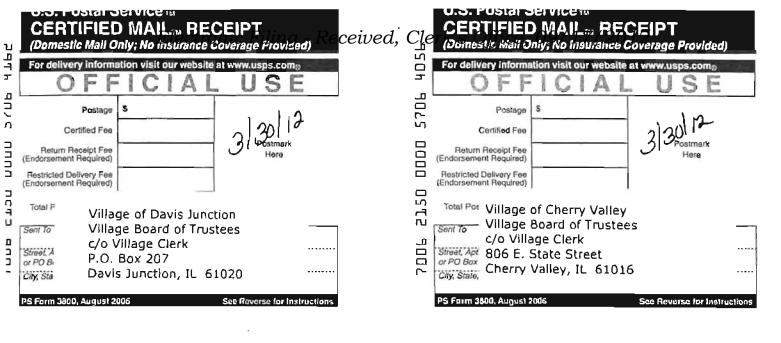
Village of Davis Junction Village Board of Trustees c/o Village Clerk P.O. Box 207 Davis Junction, IL 61020

Senator J. Bradley Burzynski 200 S. Wyman Suite 301 Rockford, IL 61101


Representative Joe Sosnowski 69th District 228-N Stratton Office Building Springfield, IL 62706

City of Rockford City Council c/o City Clerk 425 E. State Street Rockford, IL 61104

Mr. James L. Barnes Ogle County Board Chairman 304 N. Mix Street Oregon, IL 61061

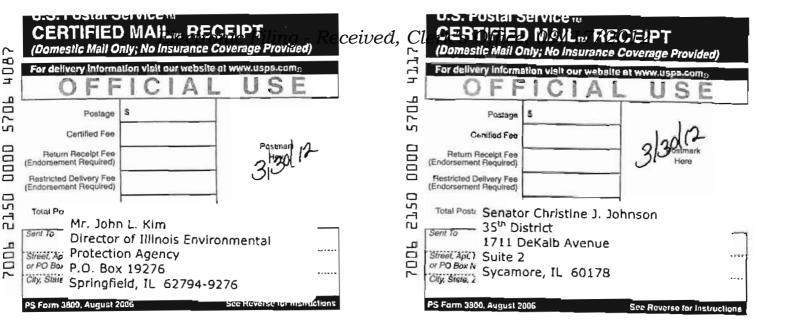









6 407D	(Domestic Mail O	Cervice 164 DMAIL 114 REC Inly; No Insurance C ation visit our website	overage Provide	
570b	Postage Cenitled Fee	\$	1 10.	
0000	Return Receipt Fee (Endorsement Required) Restricted Delivery Fee (Endorsement Required)		3 30 Horo	
21.50	301110	of Rockford		
2005	Street, Api or PO Box 425	Council City Clerk E. State Street kford, IL 61104	bolier	EXHIBIT
	PS Form 3800, August 20	100	Sae Révi	










17	U.S. Postal Service 718 CERTIFIED MAIL 178 RECEIPT (Domestic Mali Only; No Insurance Coverage Provided)				
1614 -	For delivery informa	ICIA1	us www.uspa.coms		
5706	Postage Cartilied Fee	\$	0/20/12		
0000	Return Receipt Fee (Endorsement Required) Restricted Delivery Fee (Endorsement Required)		Here		
7006 2150	Total Po Sent To 200 Street Xp Suit	ator J. Bradley E S. Wyman te 301 kford, IL 61101			
	PS Form 3800, August 2		Sea Reversa for Instructions		





CERTIFICATE OF SERVICE

The undersigned hereby certifies that he caused a copy of PETITIONER'S FIRST REQUEST FOR PRODUCTION OF DOCUMENTS to be served on the following, via email transmission on this 14th day of September, 2012:

For Winnebago County and Winnebago County Board

For Winnebago Landfill Company, LLC

David Kurlinkus Assistant State's Attorney Winnebago County Courthouse 400 W. State Street, 8th Floor Rockford, IL 61101 dkurlinkus@wincoil.us George Mueller Mueller Anderson & Associates 609 East Etna Road Ottawa, IL 61350 George Mueller george@muelleranderson.com

Mr. Charles Helsten Hinshaw & Culbertson 100 Park Avenue Rockford, IL 61105-1389 <u>chelsten@hinshawlaw.com</u>

Michael S. Blazer One of the attorneys for Petitioner